

Project Background Community Board 8 **Bike Network Connectivity** Request to study crosstown bike routes **LEGEND** (November 2015) Proposed Bicycle Route Guggenheim Project in Development Museum **Existing Bicycle Facilities** Metropolitan Protected Bicycle Path First and 456 Museum Bicycle Lane of Art Second Ave Shared Lane Protected Bike Signed Route Lanes Carl Schurz Park Central Park Hunter Coller Carl Schurz & Limited East-West John Jay John Jay Park POTANO Crosstown Bike Routes In the Upper East Side Citibike Expansion Roosevelt Limited Bike Access to Manhattan Neighborhood Waterfront **Destinations** Rockefeller E59 Greenway

University

Parks, Subway, Institutions,

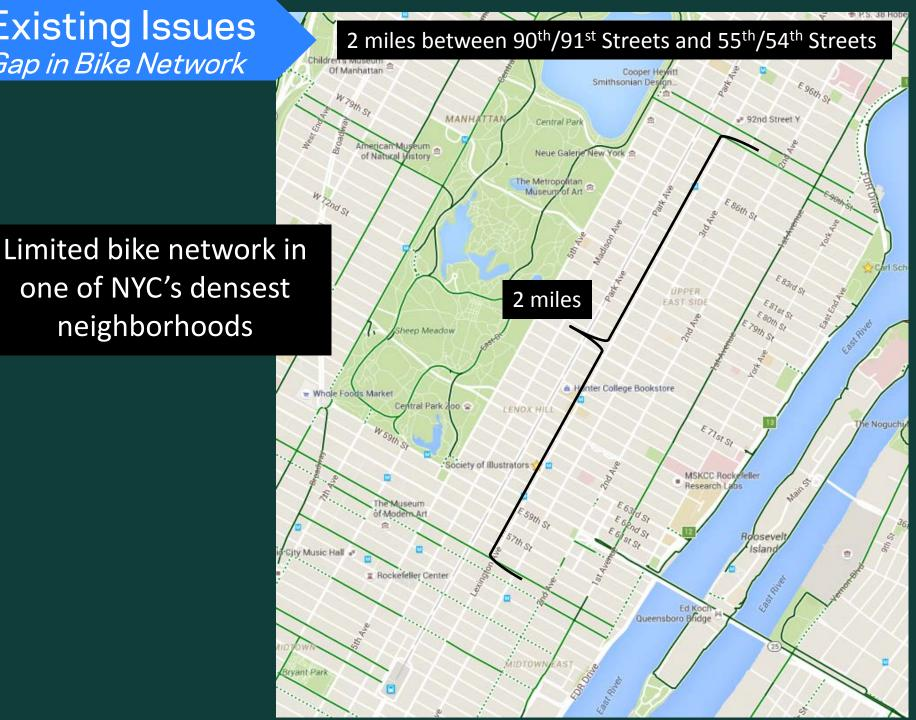
Existing Network

Project Overview



Existing Issues Gap in Bike Network

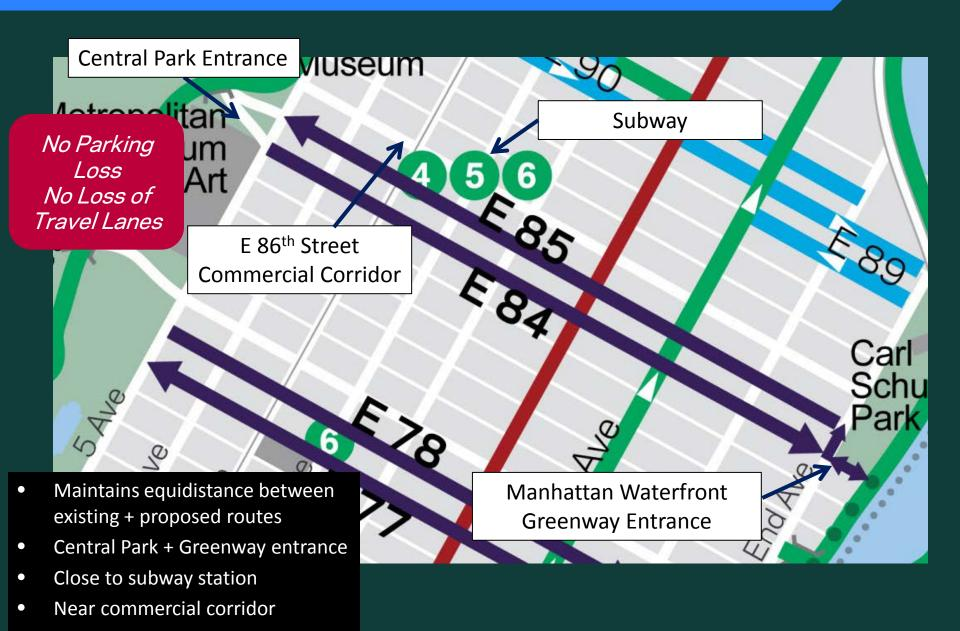
neighborhoods



Central Park and East River Esplanade Connections



E84TH & E85th Streets

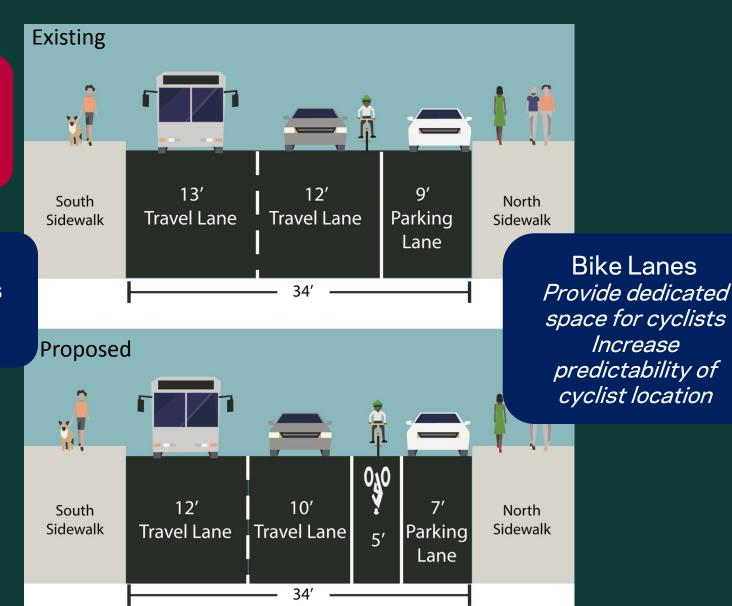


Proposed Design

84th Street between 5th Avenue & Madison Avenue

No Parking Loss No Loss of Travel Lanes

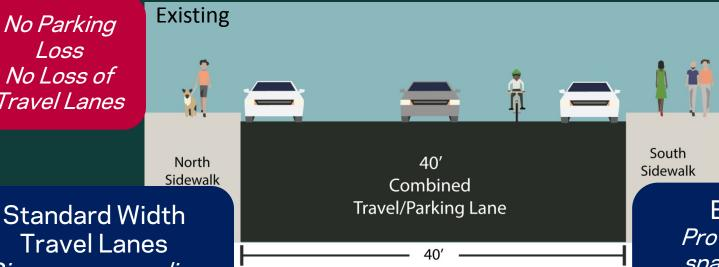
Maintain Travel Lanes *Discourage* speeding



Proposed Design

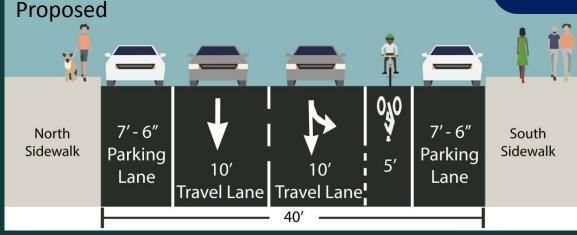
85th Street at 5th Avenue

No Parking Loss No Loss of Travel Lanes



Travel Lanes Discourage speeding Predictable movements

Bike Lanes Provide dedicated space for cyclists Increase predictability of cyclist location



E 77TH & E 78th Streets



E 67TH & E 68th Streets





Crosstown Routes

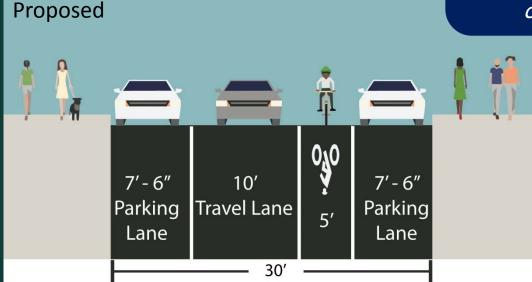
Proposed Design- 85th, 84th, 78th, 77th, 68th, 67th Streets

No Parking Loss No Loss of Travel Lanes



Standard Width Travel Lanes Discourage speeding

Bike Lanes
Provide dedicated space
for cyclists
Increase predictability of
cyclist location



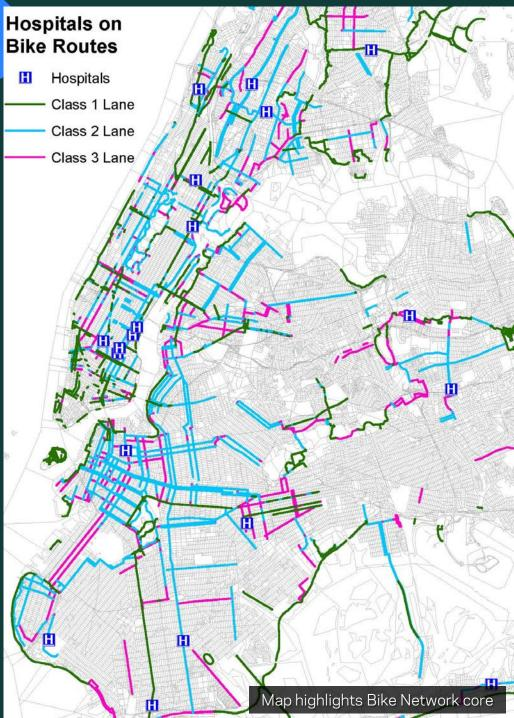
Crosstown Routes Example of Proposed Design- 85th, 84th, 78th, 77th, 68th, 67th Streets 54th St, Manhattan

Hospitals on Bike Routes

Manhattan

- 8 Hospitals
 Outer Boroughs
- 10 Hospitals





NYPD Precincts and Fire Houses on Bike Routes

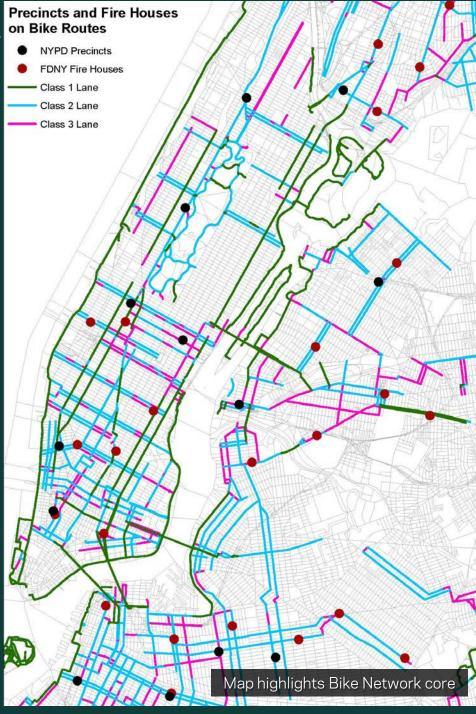
Manhattan

- 6 NYPD Precincts
- 7 Fire Houses

Outer Boroughs

- 13 NYPD Precincts
- 29 Fire Houses





Schools on Bike Routes

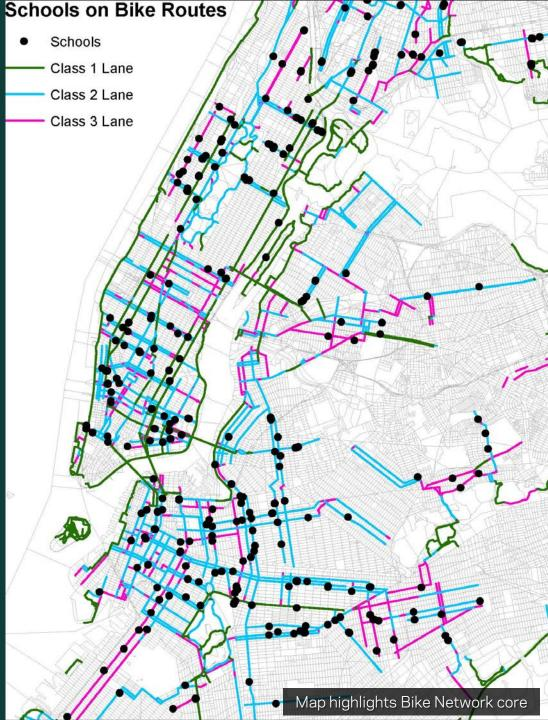
Manhattan

85 Public & Private Schools

Outer Boroughs

• 397 Public & Private Schools





Bike Routes on Bus Routes

Bike Infrastructure

• 174 Bus Routes overlap with a bike route





Summary/Benefits





- (1) Increased Safety for Road Users
 - Organizes roadway
 - Reduces speeds/calms traffic
 - Increases awareness of cyclists
- (2) New Connections Critical Crosstown Bike Routes
 - Central Park + East River Esplanade
 - Bike Share
 - 1st Ave and 2nd Ave Protected Bike Paths
 - Numerous Institutions
 - Subway



Public Engagement Commercial Bike Unit



This poster must be displayed where delivery cyclists will easily see it.

Sections § 10-157 and § 10-157.1 of the New York City Administrative Code regulate businesses using a bicycle for commercial purposes. The responsibilities listed below are imposed by law. Failure to comply with these requirements may subject violators to legal sanctions.

Commercial bicyclists must obey all traffic laws and rules. These laws include, but are not limited to, the following requirements:







Do not wear more an one earphone hile ridina



red lights and



Use a white eadlight and red



Commercial bicyclists must



upper body apparel name and bicyclist's 3-digit ID number on the back in lettering at least 1 inch high.



helmet in good



to include each cyclist's:

Unique 3-digit ID numbe

eview of DOT

when riding on behalf of the business,

address and Bicyclist's name photo and 3-digit

Business owners must provide the above items.

Business owners who employ commercial bicyclists must

Equip commercial bicycles with the following, in addition to the items required above:

- · White headlight and red taillight
- Metal or plastic sign in good condition at least 3 inches by 5 inches with the business' name and a unique bicycle ID





For more, please visit nyc.gov/bikes







DOT can coordinate Commercial Bike Unit safety



For more information visit: http://www.nyc.gov/html/dot/html/bicyclists/commercial-cyclists.shtml#bicyclists

Questions?

Thank You

nyc.gov/dot