157 East 78th Street HouseIndividual Landmark157 East 78th Street

COMMUNITY BOARD 8 Landmarks Committee Public Hearing 14 APRIL 2025



Contents

- Introduction
- Site Information
- Historic Background
- Neighborhood Study
- Proposed Design

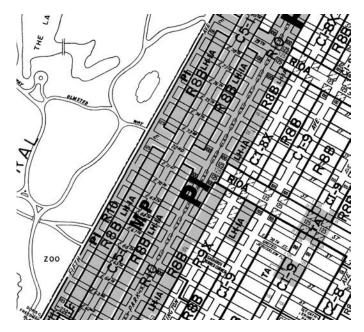
<u>Introduction</u>

<u>Introduction</u>









ZONING DISTRICT INFORMATION

Zoning Map: 8C

157 East 78th Street Individual Landmark Manhattan, Borough 1 Block/Lot: 1413/24

Zoning District: R-8B, C1-8X

Year Built: 1861

Community District: Manhattan Community District 8
City Council District: Council District 4
School District: 02
Police Precinct: 19
Fire Company: E022
Sanitation Borough: 1
Sanitation District: 08
Sanitation Subsection: 3A



PROPERTY INFORMATION

Zoning Map: 8C

157 East 78th Street Individual Landmark Manhattan, Borough 1 Block/Lot: 1413/24

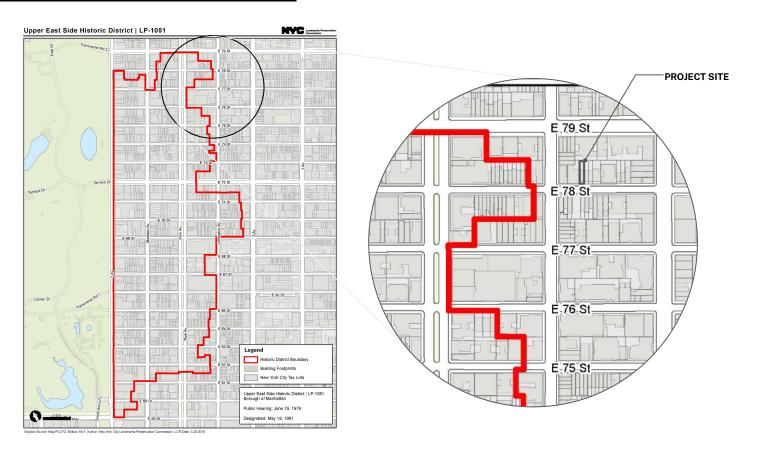
Street Width: Narrow (60')
Building Class: One & Two Family Dwellings
Number of Buildings: 1
Number of Floors: 4
Gross Floor Area: 2,880 sq. ft.
Lot Area: 1,839 sq. ft.
Lot Frontage: 18 ft
Lot Depth: 102.17 ft
Lot Type: Interior
Land Use: One & Two Family Buildings

Max. FAR: Residential: 4.0 Commercial: 9.0

Max. Allowable FA: 3,105.84 sq. ft. (per Duane Morris)

Yard Requirement: Residential: 30' (Rear)
Height and Setback: Front Yard Setback to align with
neighboring building to the east.
Building:
15' setback above 55' min-65' max base height;
75' max building height

Upper East Side Historic District







Streetview. Looking NW towards Project Site.



Streetview. Looking NE towards Project Site.





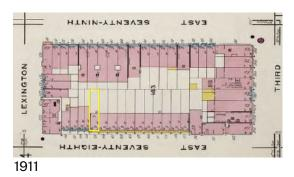


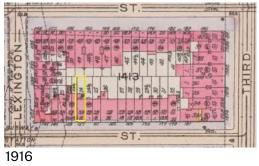
10

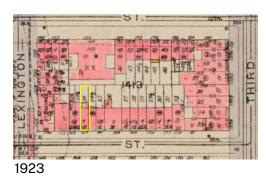
Existing Front Elevation View.

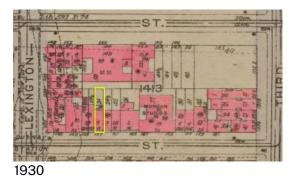
Historic Background

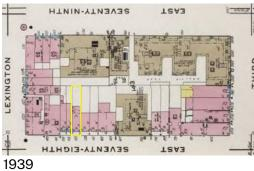
Historic Background

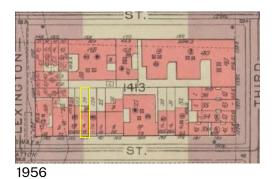












<u>Historic Background</u> 1928



East 78th Street, 1928. New York Public Library

Historic Background c.1930a




East 78th Street, 1930, New York Public Library.

PROJECT SITE



East 78th Street, 1930, New York Public Library.

Historic Background 1939




Private dwelling at 163-5 East Seventy-eighth Street, which has been purchased for occupancy by a New York merchant, 1939 New York Times, New York Public Library.

<u>Historic Background</u> 1939






East 78th Street, 1939. Tax Photo, NYC Municipal Archives.





Historic Background c.1979



157 East 78th Street House, The Landmarks
Preservation Commission Designation Photo Collection.



157 East 78th Street House, The Landmarks Preservation Commission Designation Photo Collection.



17

157 East 78th Street House, The Landmarks Preservation Commission Designation Photo Collection.

Historic Background c.1979



159 East 78th Street House, The Landmarks Preservation Commission Designation Photo Collection.



159 East 78th Street House, The Landmarks Preservation Commission Designation Photo Collection.



18

159 East 78th Street House, The Landmarks Preservation Commission Designation Photo Collection.

PROJECT SITE

<u>Historic Background</u> c.1979



161 East 78th Street House, The Landmarks Preservation Commission Designation Photo Collection.




161 East 78th Street House, The Landmarks Preservation Commission Designation Photo Collection.



161 East 78th Street House, The Landmarks Preservation Commission Designation Photo Collection.

Historic Background c.1979



163-165 East 78th Street, The Landmarks Preservation Commission Designation Photo Collection.

PROJECT SITE



163-165 East 78th Street, The Landmarks Preservation Commission Designation Photo Collection.



163-165 East 78th Street, The Landmarks Preservation Commission Designation Photo Collection.

Historic Background 1980

PROJECT SITE



East 78th Street Houses, view of south facades. Landmarks Preservation Commission.



East 78th Street Houses, view of south facade of 159. Landmarks Preservation Commission.



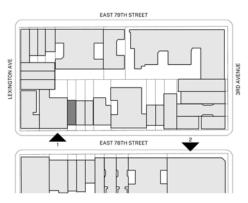
East 78th Street Houses, view of ,main entry door of 159. Landmarks Preservation Commission.

Neighborhood Study

Neighborhood Study Street Elevation @ East 78th Street



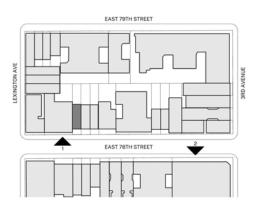
1 North Street Elevation. Composite photo survey.



Neighborhood Study Street Elevation @ East 78th Street



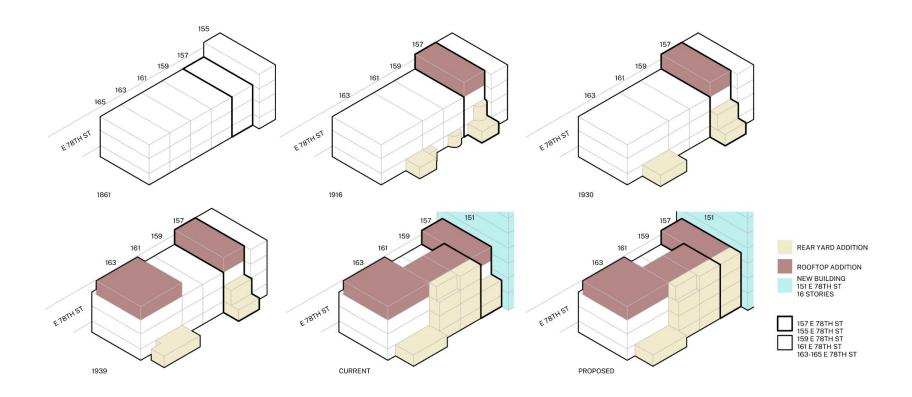
2 South Street Elevation. Composite photo survey.



Neighborhood Study Block Plan



Neighborhood Study Building Alteration Timeline



Neighborhood Study Existing Rear Facades







Neighborhood Study Existing Rear Facades



Neighborhood Study Front Entrances







157 159 161

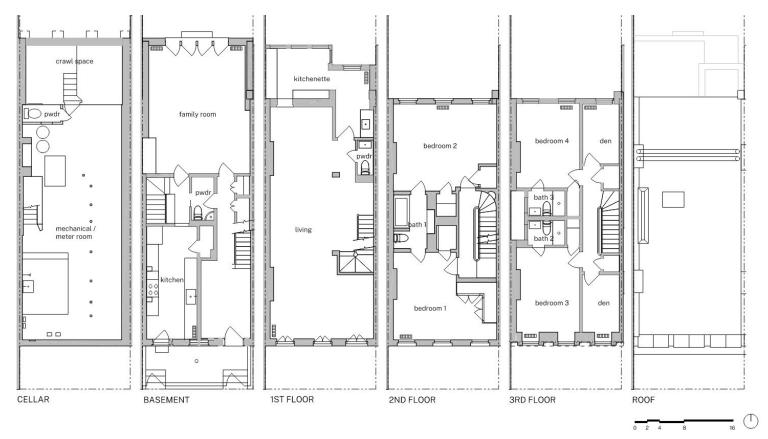
Neighborhood Study Front Entrances



163-165

Proposed Design

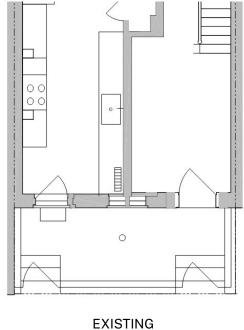
Existing Floor Plans

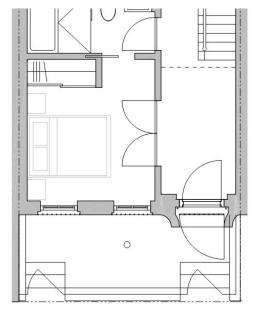


Proposed Floor Plans



Front Facade Enlarged Plan





NG PROPOSED

Exterior Elevations Front Facade

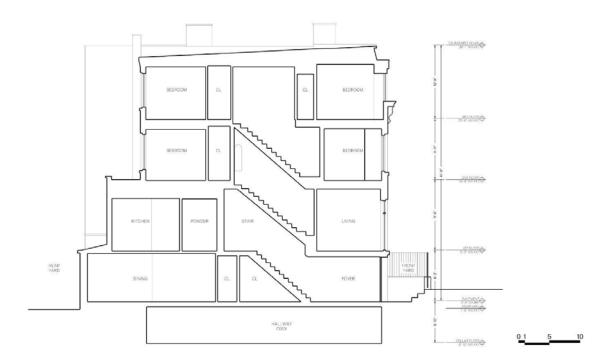


Entrance History



Model F 36

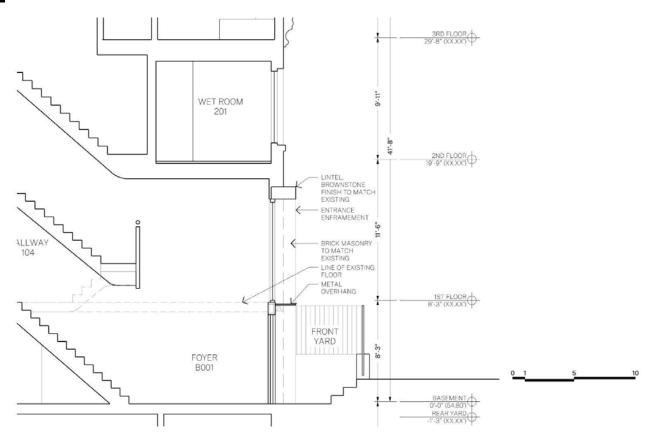
N-S Building Section Existing



N-S Building Section Proposed



Enlarged Section Entrance

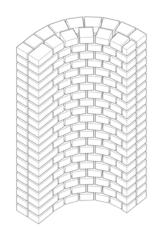


Exterior Elevation South



- 1 juliette balcony railing
- 2 entrance overhang
- 3 entry door
- 4 new window to replace door
- 5 brownstone & brick masonry enframement

Entrance Enframement



Axonometric Diagram. Standard brick modules arrayed along a curve.








Top to Bottom: Curved brick walls using standard bricks, Double Stoop House, Park Slope, Brooklyn.

Exterior Elevations Rear Facade



Exterior Elevation North

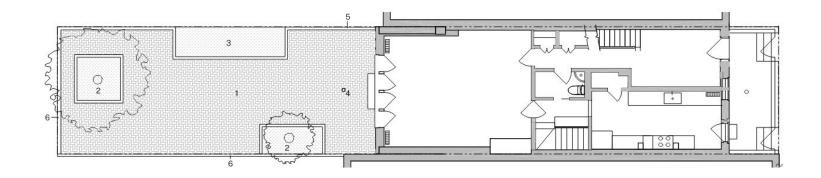






<u>Appendix</u>

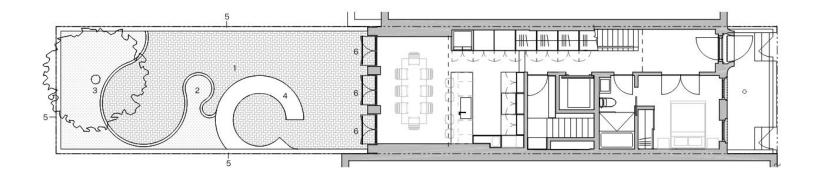
Existing Rear Yard Plan



- 1 BRICK PAVER
- 2 TREE IN PLANTER
- 3 PLANTER
- 4 DRAIN
- 5 CHAINLINK FENCE
- 6 WOOD FENCE OVER RETAINING WALL



Proposed Rear Yard Plan



- 1 BRICK PAVER
- 2 PLANTER
- 3 EXISTING TREE TO REMAIN
- 4 OUTDOOR BAR
- 5 NEW WOOD FENCE OVER NEW BRICK WALL
- 6 NEW TRENCH DRAIN



163-165 East 78th Street Approved LPC application





Entrance Enframement



38 & 40 8th Avenue, Park Slope Historic District





50 8th Avenue, Park Slope Historic District

Italianate Architectural Details



Entrance Bracket Detail



Enframement, Upper East Side Townhouse, MKCA



Arched openings.

Thank you!

